Napa County Groundwater Resources: Overview of Studies & Monitoring Plan 2012

presentation for





*by*Vicki Kretsinger Grabert

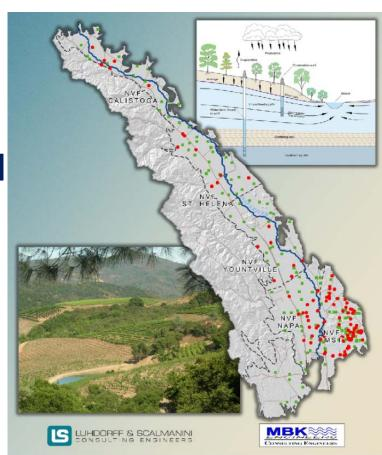
Luhdorff & Scalmanini, Consulting Engineers

July 26, 2012



Presentation Overview

- Key Recent Groundwater Studies and CASGEM Program (2009-2011)
- Study Recommendations and Data Gaps
- Hydrogeologic Conceptualization & Characterization (2012)
- GW Monitoring Plan 2012




Napa Co. Comprehensive GW Monitoring Program

Data Management System (DMS)
 [Task 1 TM]

Evaluation of Data [Task 2 TM]

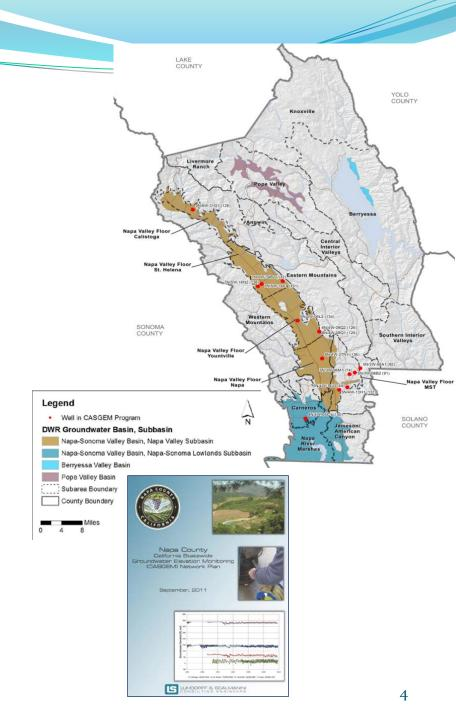
- Evaluation of County GW Model [Task 3.2 TM]
- Guidance on Precipitation & Streamflow Monitoring [Task 3.3 TM]
- Napa County GW Conditions [Task 4, Report]
- GW Planning Considerations & Ordinance & Permit Process
 [Task 5 TM]
- Executive Summary

Available on Napa County web site at: http://www.countyofnapa.org/bos/grac



CASGEM Network Plan (2011)

- Provide representative GW conditions in Napa County GW basins, subbasins, and/or subareas
- Provide systematic GW elevations to demonstrate seasonal & long-term trends
- Subset of overall countywide monitoring program
- 14 wells in initial program; increased to 19 (as of 6/12)



Study Recommendations & Data Gaps

Broad Criteria Identifying Countywide Monitoring Needs

- Some Subareas sparse Level and/or Quality data (and/or lack of info related to measured well)
- Subareas where population/ag or other GW demands are relatively greater
- Improved overall spatial (horizontal and vertical) distribution
- Improve understanding of SW/GW interrelationships

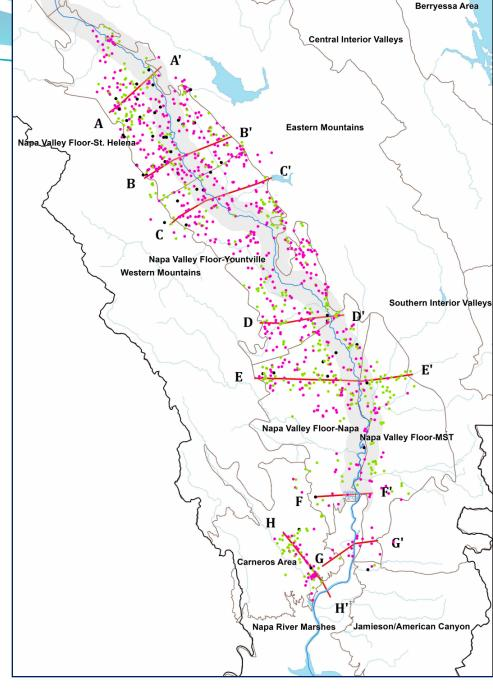
Updated Conceptualization & Characterization of Hydrogeologic Conditions in Napa County

Project Overview/Work by LSCE & MBK

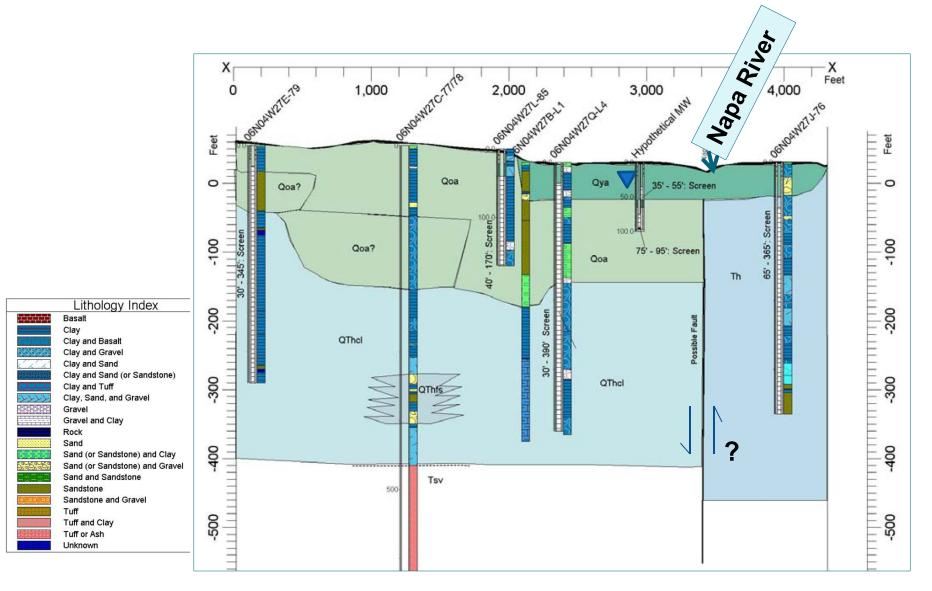
- **Task 1:** Updated hydrogeologic conceptualization and characterization for priority areas
- **Task 2:** ID supplemental GW monitoring wells for high priority areas
- **Task 3:** Refine and further characterize areas with greatest recharge potential
- **Task 4:** Guidance for CEQA-related issues and analysis of SW/GW interactions

Task 1: Geologic Data and Cross Sections

- Update with decades of geologic data
- 1087 drillers' reports reviewed
 - 632 Domestic
 - 409 Irrigation wells
 - Other (undesignated well type and/or testholes)

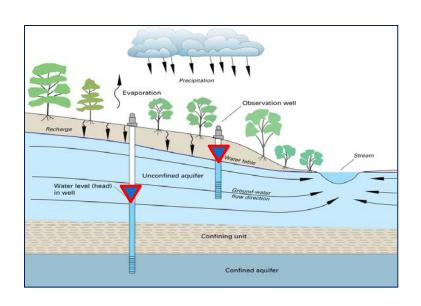


Geologic Cross Section E-E' (excerpt)



Task 2: Example of Groundwater Level Monitoring Objective

Further evaluate SW-GW interaction



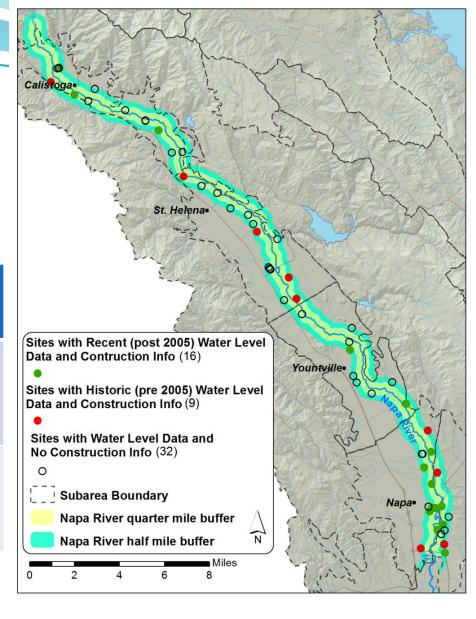


Indirect Connection



Task 2 - Connecting wells with WL Data to Well Construction Data

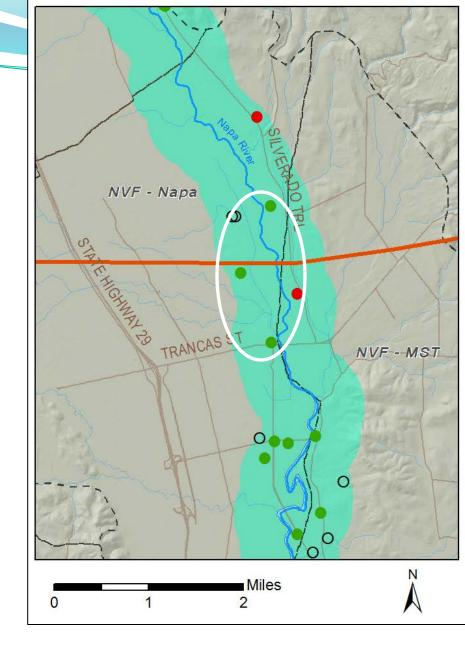
	1/4 mile buffer	½ mile buffer
Non-Geotracker sites with WL data and Driller's Log	6	16
Geotracker sites with WL data and Driller's Log	6	9

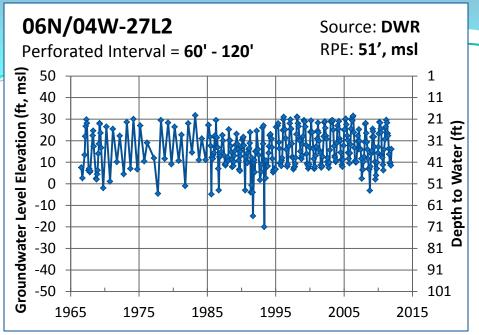


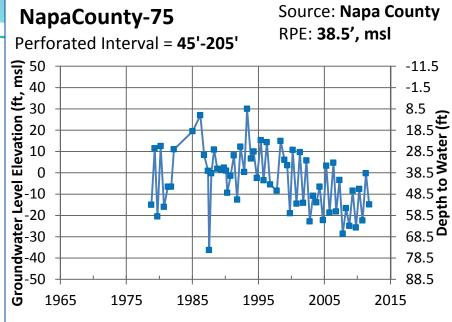
Critical to Understand GW Levels and Quality Relative to Well Construction and the Aquifer System.

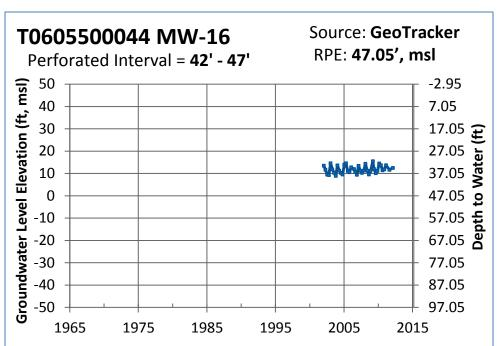
Task 2 – NVF Napa: Comparing WL Data and Well Construction

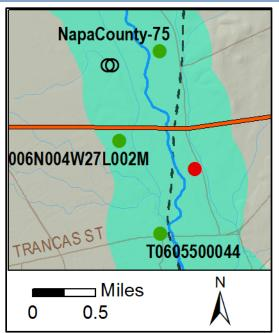
- Sites with Recent
 (post 2005) water level data
 and construction info
- Sites with Historical (pre 2005) water level data and construction info
- O Sites with water level data and no construction info





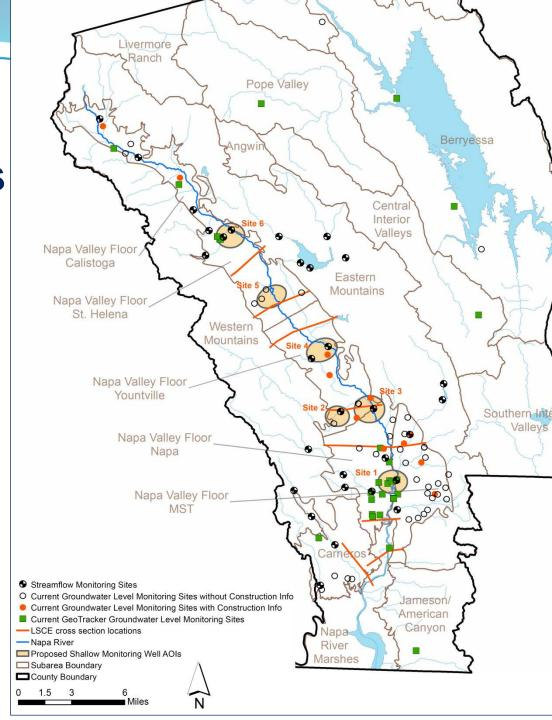






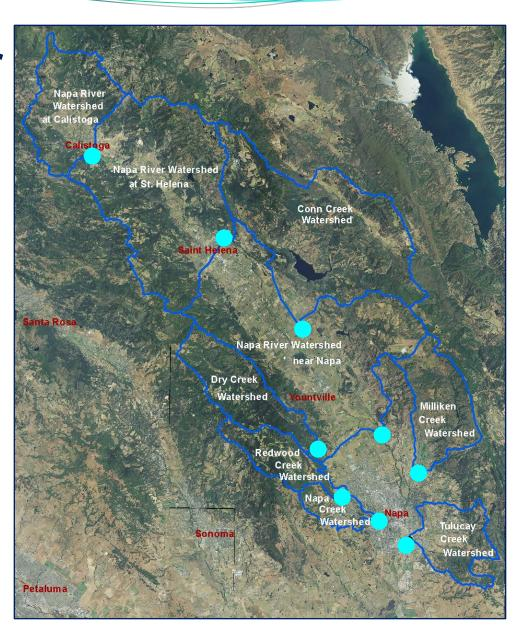
SW/GW Related Recommendations

- Build on 2012 hydrogeologic conceptualization
- Examine SW-GW interrelationships
- Near streamflow monitoring sites
- Preferably near MWs with some prior WL record (and w/ well info)



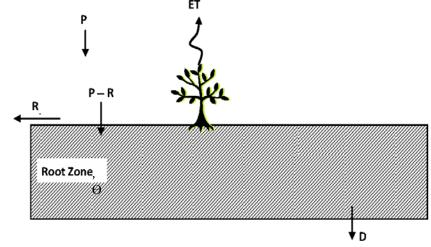
Task 3: Groundwater Recharge Estimate

- Estimate GW
 recharge with water
 balance method for
 nine gauged(•)
 subwatersheds
- Extrapolate results for Napa River watershed and/or county



Water Balance

- GW recharge estimated with soil moisture model that considers:
 - Precipitation on subwatershed
 - Runoff as the gauged streamflow
 - Infiltration of precip to root-zone soils
 - ET from plants, vines, & trees
 - Soil moisture storage



Recharge = P − R − ET − change in Θ

Review of Napa County Water Resources Goals

- Goal CON-12: Collect info about status of SW and GW resources to provide for improved forecasting of future supplies and effective management of the resources in each of the County's watersheds.
- Action Item CON WR-4: Implement a countywide watershed monitoring program to assess the health of the County's watersheds...
- Action Item CON WR-8: County shall monitor GW/SW interrelationships, using County-owned MWs and stream and precipitation gauges, data obtained from private property owners on a voluntary basis, data obtained via conditions of approval associated with discretionary projects, data from DWR and other agencies and organizations...

Groundwater Monitoring Plan 2012 Draft Plan Outline:

- 1: Introduction
- 2: Hydrogeology of Napa County
- ➤ 3: GW Resources Goals and Monitoring Objectives
 - 4: GW Monitoring Network Design and Development
 - 5: GW Data Management
 - 6: Reporting and Assessment

GW Level and Quality Monitoring Objectives

Overall Objectives

- Monitoring aligned with County water resources goals
- Address data gaps: provide infill, replacement, and/or project-specific monitoring as needed
- Coordinate with other entities on collection and incorporation of GW quality data in the DMS



GW Level Monitoring Objectives

- GW conditions, including local and regional water supply availability & reliability
- GW Budget: refine estimates of GW inflows (basin inflows, recharge, rainfall, streamflow, irrigation, ...), GW outflows (pumping, ET, basin outflow, ...) & change in GW storage
- Improve understanding of occurrence & movement of GW, trends, & factors related to trends
- Further evaluate SW-GW interaction



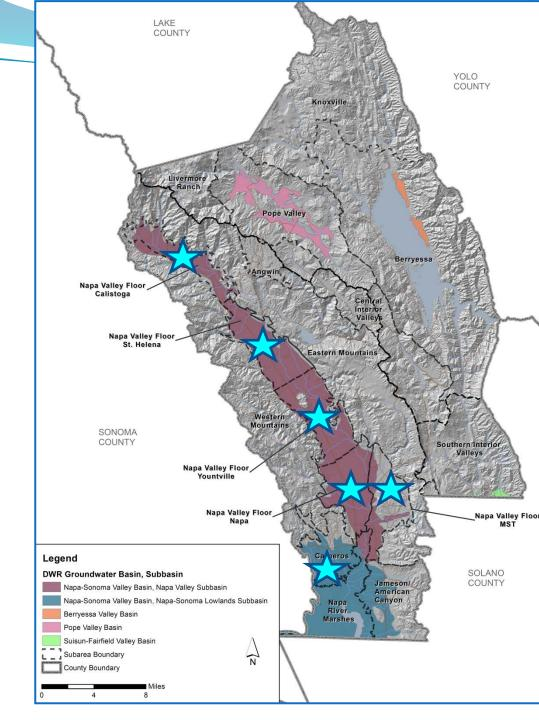
GW Quality Monitoring Objectives

- Evaluate GW quality conditions in Subareas; differences in WQ spatially between areas & vertically within a Subarea
- Assess changes & trends in GW quality, and corresponding factors for changes
- Establish baseline conditions in areas of potential salt water intrusion (e.g., Carneros, Jameson/American Canyon and Napa River Marshes Subareas)
- Detect the occurrence of & factors attributable to natural (e.g., general minerals and trace metals) or other constituents



GW Levels: Priority Subareas

- NVF-Calistoga
- NVF- St. Helena
- NVF- Yountville
- NVF-Napa
- NVF-MST
- Carneros

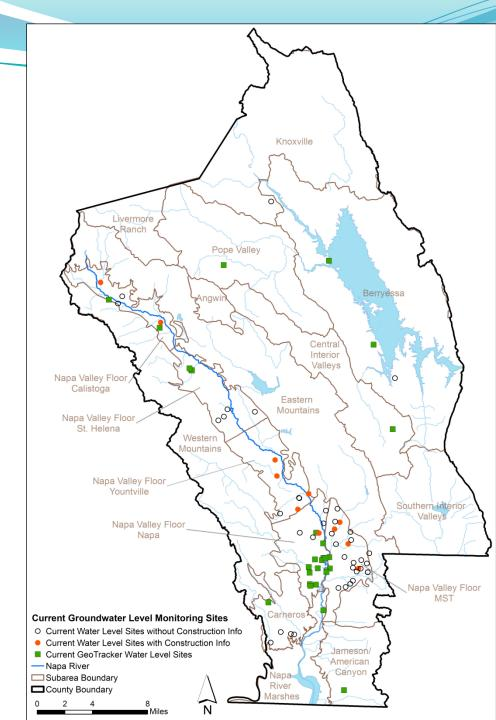


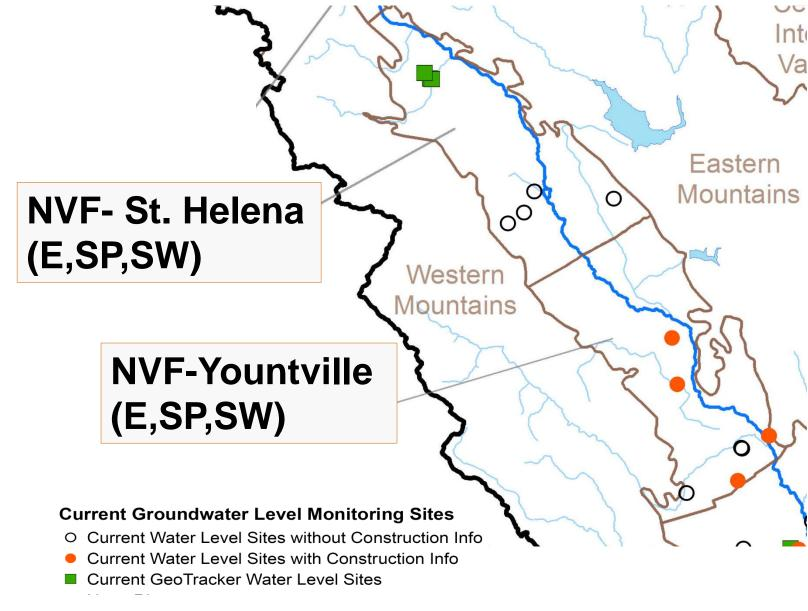
GW Levels: Priority Subareas

- NVF-Calistoga (E,SP,SW)
- NVF- St. Helena (E,SP,SW)
- NVF- Yountville (E,SP,SW)
- NVF-Napa (R,SP,SW)
- NVF-MST (R,SP,SW)
- Carneros (E,B)

79 Current Sites

E= Expand; R= Refine SP= Spatial Coverage; SW= SW/GW Interaction

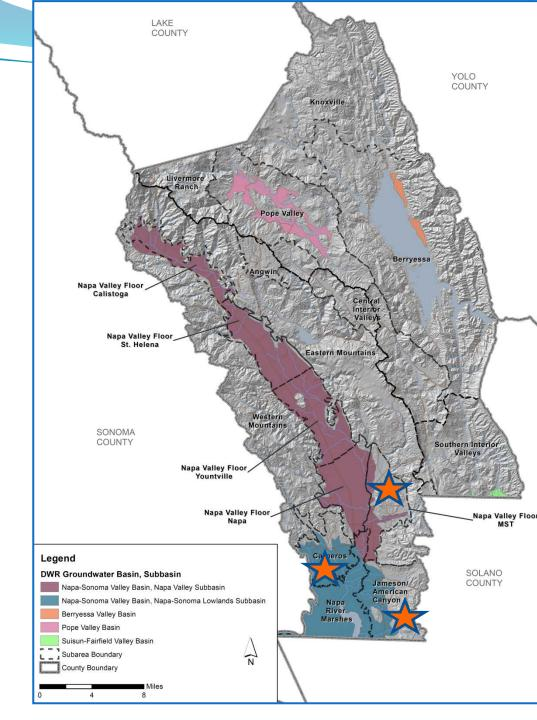




Example Subareas: GW Levels & Data Gaps

GW Quality: Priority Subareas

- NVF-MST
- Carneros
- Jameson/American Canyon

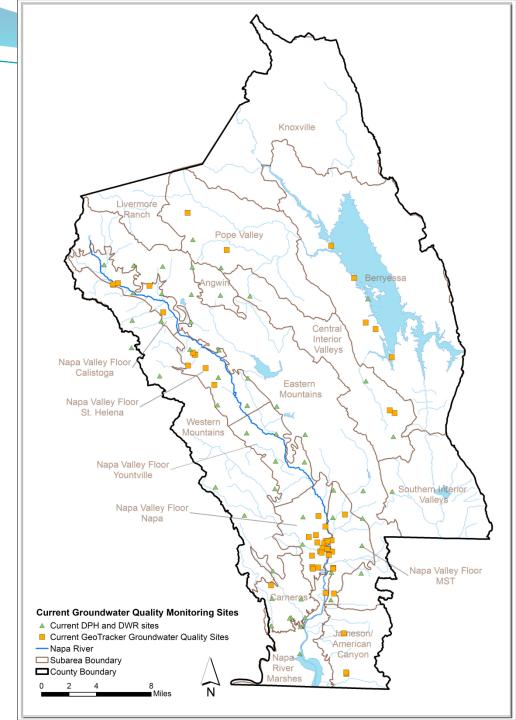


GW Quality: Priority Subareas

- NVF-MST (R,SP)
- Carneros (R, SP)
- Jameson/American
 Canyon (E,B,SP)
- Coordinate w/GW Level Monitoring

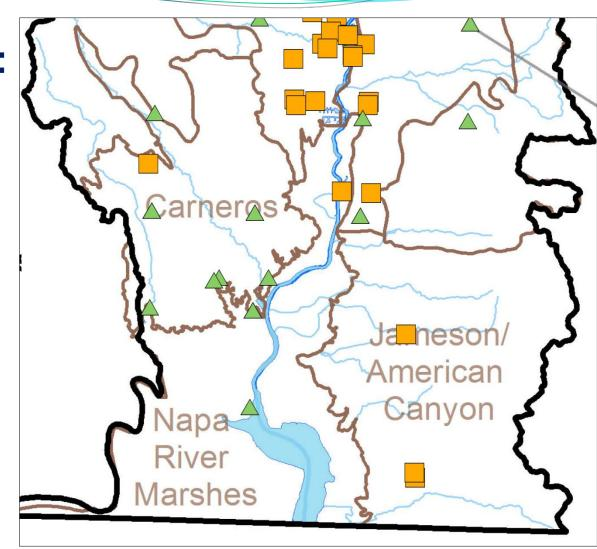
185 Current Sites

E= Expand; R= Refine SP= Spatial Coverage; B= Baseline



Example Subarea: GW Quality

- Carneros (R, SP)
- Jameson/ American Canyon (E,B,SP)



Napa County Groundwater Program

Next Steps

- Completed Draft of Groundwater Monitoring Plan (August 2012)
- Report on Updated Hydrogeologic Characterization & Conceptualization (Fall 2012), including:
 - Geologic maps and cross sections
 - Recharge area map
 - Groundwater recharge estimate
 - Groundwater level monitoring recommendations

Thank You

Discussion & Questions