

Integrated Regional Water Management Plan

Brownfields Project Site Assessments and Area-wide Planning

Stephen McCord, MEI Atley Keller, LGC WICC Meeting 24 January 2019



What is a "Brownfield"?

- "... real property, the expansion, redevelopment, or reuse of which may be complicated by the presence or potential presence of hazardous substances, pollutants, contaminants, controlled substances, petroleum or petroleum products, or is mine-scarred land."
- Liability protection, funds & technical assistance (not enforcement) to assess and clean up sites

Small Business Liability Relief and Brownfields Revitalization Act (Jan. 2002); 2018 BUILD Act amendments





- Assessment & cleanup grants available
- Participation / access is voluntary
- Assessments are free
- Results are public (but not publicized)

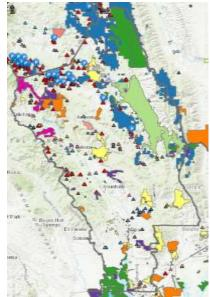




Program Eligibility

- Listed or proposedSuperfund sites;
- Subject court orders/ decrees under CERCLA;
- X Controlled by US government*

- Private land (to be transferred)
- Tribal land
- State/local gov't land



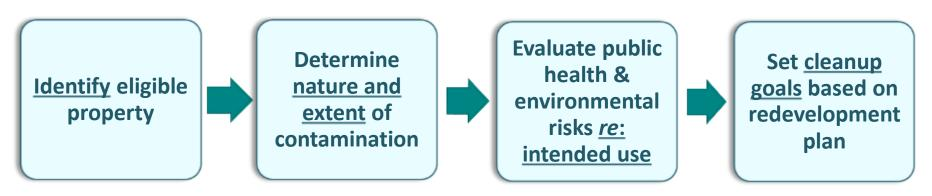
* Unless held in trust for an Indian Tribe



Brownfields Clean-Up & Reuse Process

Integrated Regional Water Management Plan

Assessment Process:



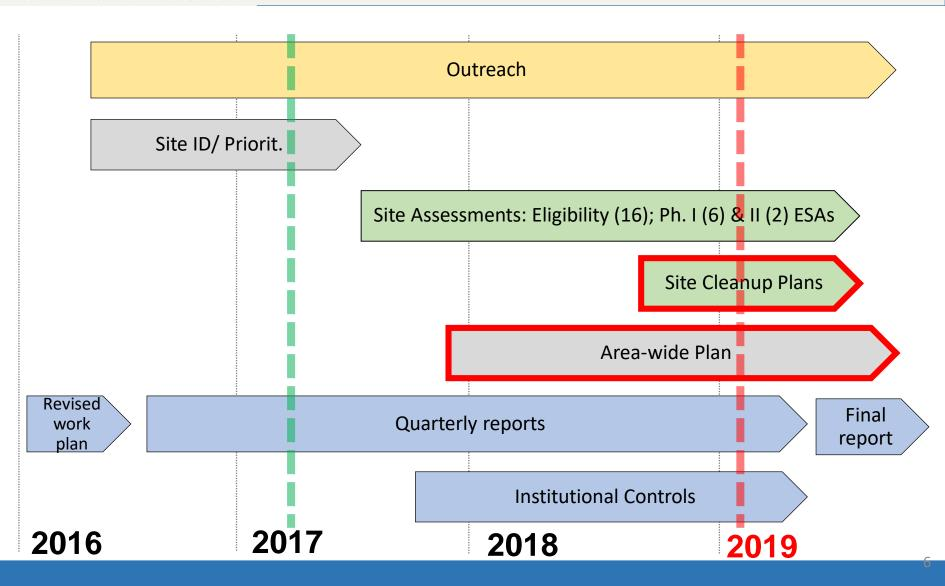
Clean-up & Reuse Process:

- 1. Transfer parcel to public ownership
- 2. Implement the remedy & reuse plan

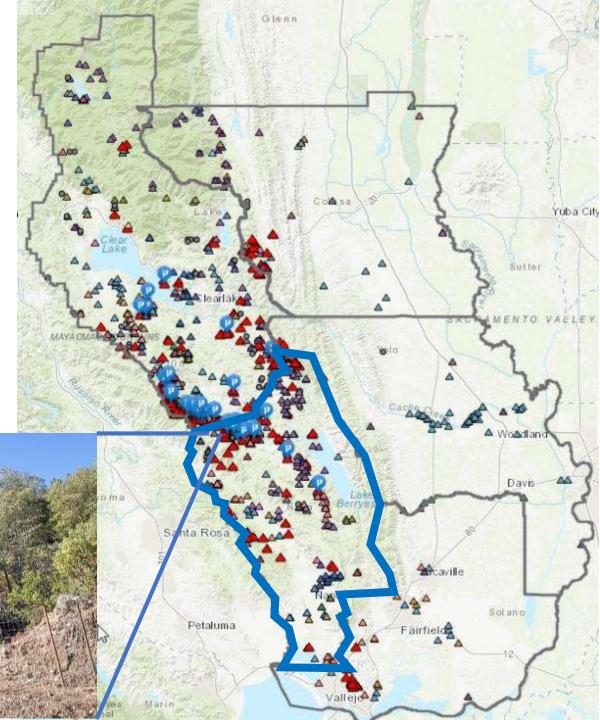


What we've done so far ...

Integrated Regional Water Management Plan



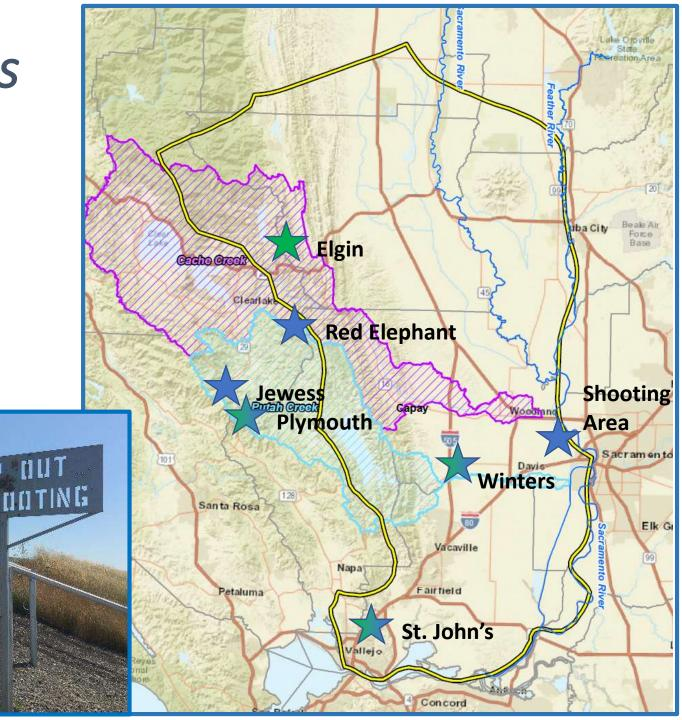
Many Mines in Napa County



Project Sites Assessed; now doing Clean-up **Plans**

> FOREIDCE BELAN

EEP UUT





Primary Challenges

- Landowner cooperation (multiple, suspicious, absent)
- Other priorities (drought, flood, fire)
- Diffuse, legacy contamination
- No promises post-assessment








Good Signs

- Lot\$ of potential funding
- Fires cleared the way (and encourages funding)
- Broad interest among municipalities, districts, regulators, and land managers
- Capable agency staff & contractors
- Rich history

What resources (museums, books, people, etc.) should be reviewed?





Upcoming Activities

- Phase II ESA for Winters WWTP (Yolo)
- Cleanup Plan for Elgin Mine (Colusa)
- Cleanup Plan for Plymouth Mine
- Phase II ESA & Cleanup Plan for St. John's Mine (Solano)
- Finalize Area-Wide Plan





Area-Wide Plan Objectives


- Protect public health & environment
- Support local economy
- Reflect community's vision





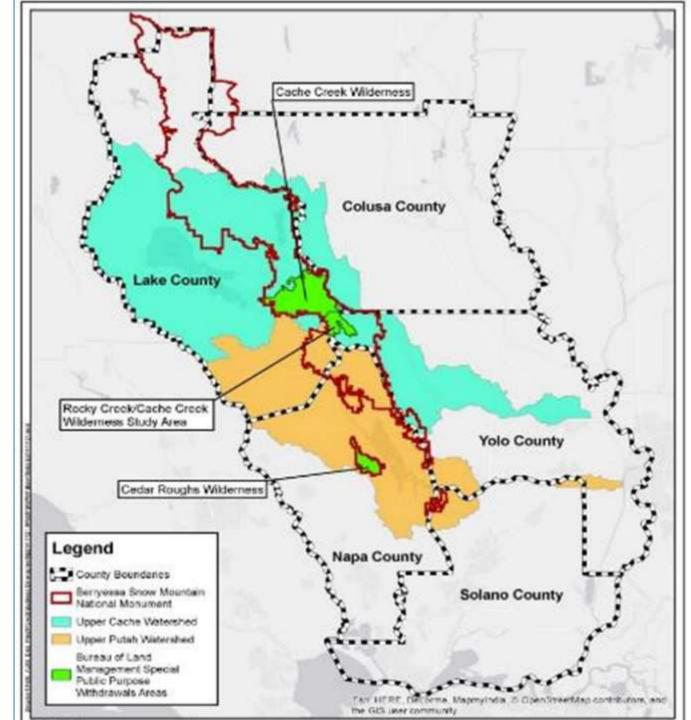
Plan Contents

- I. Project Background
- II. Community Engagement
- **III. Existing Conditions**
- IV. Assessment Activities
- V. Regional Priorities
- VI. Implementation Strategy VII. Appendices



Regional Context & Priorities

What other areas & features should be considered for prioritizing sites to assess and clean?





Looking for Feedback

- > What is most important in YOUR community?
- How can we make sure the plan is useful to YOU?
- Any upcoming projects/ needs to incorporate?
- Volunteers to review the document for direct feedback?





Upcoming Meetings

- ✓ Yolo WRA Tech. Com. Oct. 4, 2018
- ✓ Lake Co. Planning & Public Works Jan. 10, 2019
- ✓ Middletown Area Town Hall (MATH) Jan. 10, 2019
- ✓ City of Winters WWTP Jan. 14, 2019
- ✓ Napa Co. Watershed Info. & Conservation Council (WICC) – Jan. 24, 2019
- Colusa Co. RCD Feb. 19, 2019
- City of Vallejo (Solano Co.) ?



Other Relevant Updates

- Corona & Twin Peaks (Napa Co.) Wrapping up
- Oat Hill Rd. project (Napa Co. Measure A) Starting
- Yocha Dehe Developing projects
- BLM (Ukiah Office) Ongoing assessments & cleanups



For more information

Stephen McCord McCord Environmental, Inc. sam@mccenv.com 530-220-3165 www.mccenv.com Danielle Dolan Local Government Commission ddolan@lgc.org 916-448-1198 x311 www.lgc.org